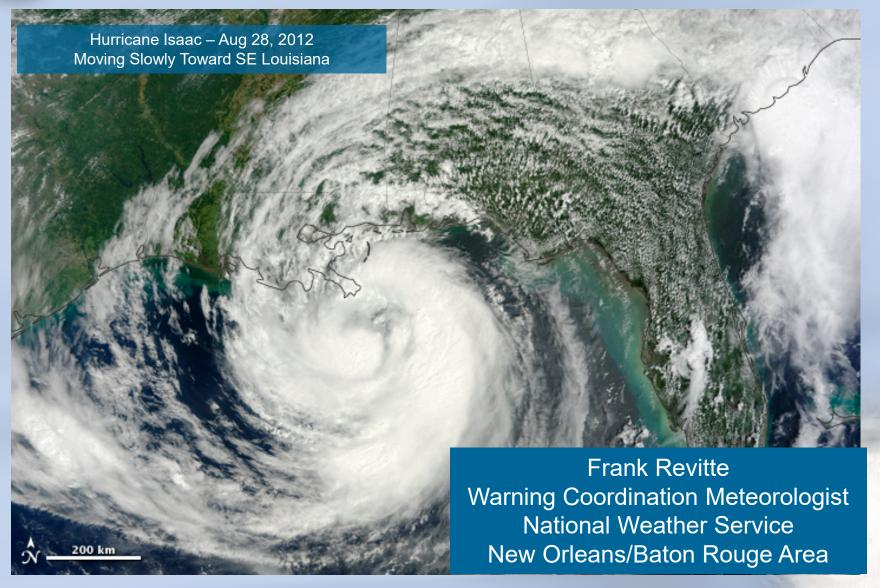


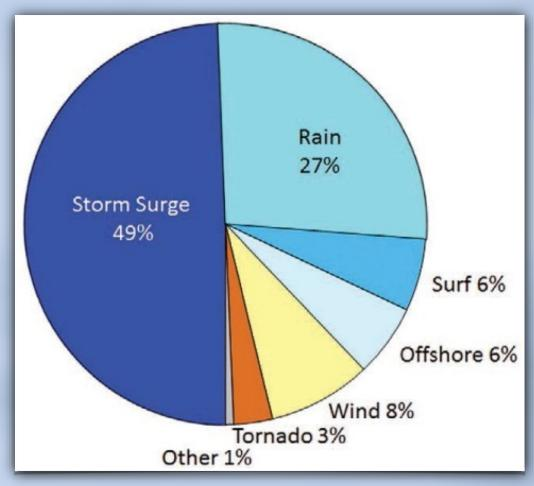
#### **Extreme Weather Impacts**



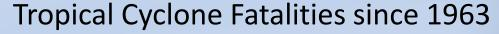




#### **Know Your Threats and Impacts**



- NWS Mission Statement
- "Protection of Life and Property"
- Water related hazards
   storm surge and fresh
   water flooding (heavy
   rain) are the greatest
   threat to loss of life

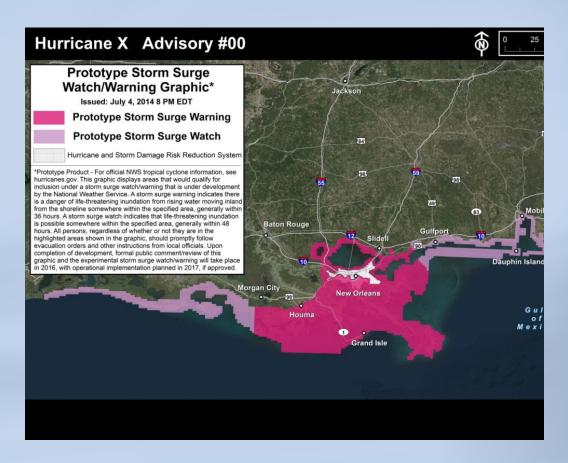






## Storm Surge Watch/Warning

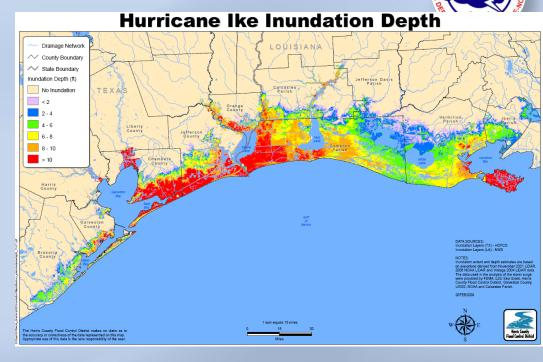
a formal NWS product addressing storm surge threat

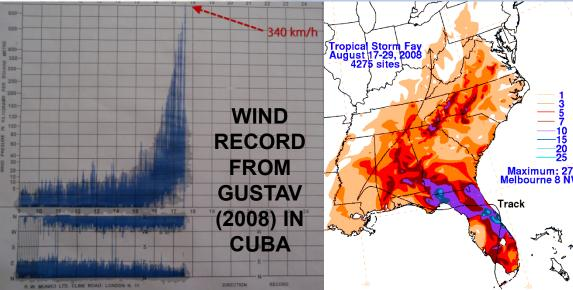


- Storm Surge Watch –
   there is a possibility of
   life-threatening storm
   surge inundation within
   48 hours
- Storm Surge Warning –
   there is a danger of life threatening storm surge
   inundation within 36
   hours

#### Use an All Hazards Approach

- Winds
- Storm surge
- Rainfall and inland fresh water flooding
- Tornadoes

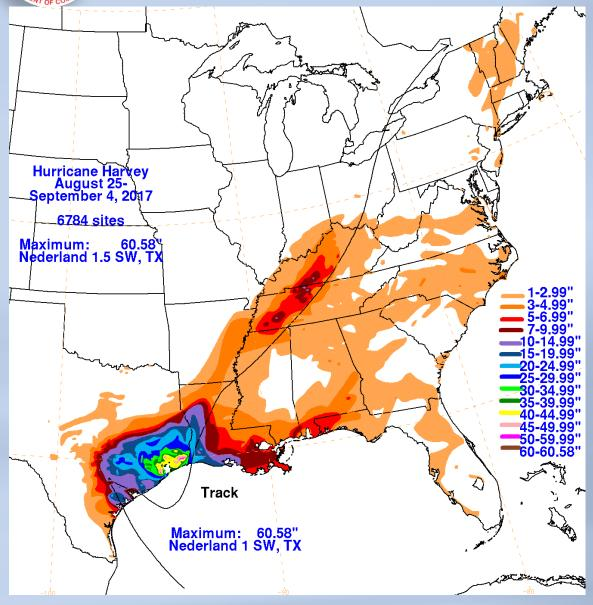






# WEATHER SERIES

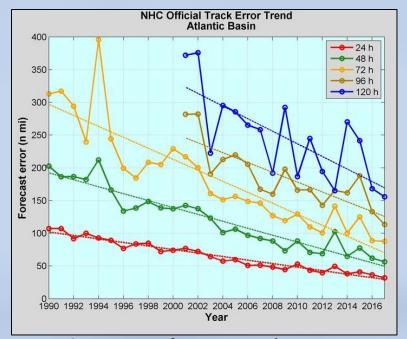
### 2017 Hurricane Harvey

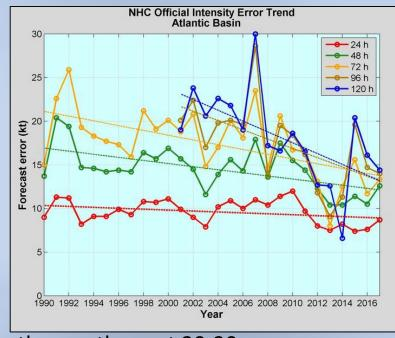


- Landfall Intensity was a Category 4
  - Estimated wind130mph east ofRockport Tx
- However most of the extreme rainfall/flood damage from Harvey occurred when it was a Tropical Storm.



# Understand the weather forecast information and associated accuracy





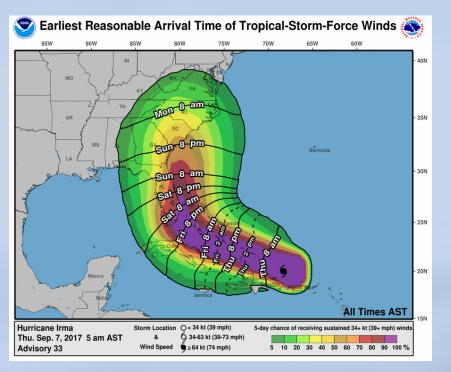
- Hurricane Track Forecast have improved greatly over the past 20-30 years.
  - A 3-day forecast today is about as accurate as a 1-day forecast was in the 1990s
- Hurricane Intensity Forecast have improved only modestly during the past 25 years.
  - 48 hour forecast error is about 1 Saffir Simpson Category
- Weather Forecasts/Warnings are not perfect!
- Use appropriate tools to account for current state of science.





## NHC Arrival of Tropical Storm-Force-Winds Graphics







- Primary graphic depicts the "earliest reasonable" time window that individuals can safely assume will be free from tropical-storm-force winds
  - no more than a 1 in 10 chance of onset before this time
- A secondary graphic shows the "most likely" arrival time the time before or after which the onset of TS-force winds is equally likely



#### Have a *Realistic* Plan

Five-day plans are great, but you won't always have five days of lead time on the Gulf Coast



#### **Hurricane Michael 2018**

- Wasn't classified as a tropical storm until about 72 hrs before landfall as a category 5 hurricane
- Intensified from 75 mph
  winds (category 1) to 130
  mph winds (category 4) in
  42 hours



## Lead Time is Great, but...

Five-day plans are great, but you won't always have five days of lead time on the Gulf Coast

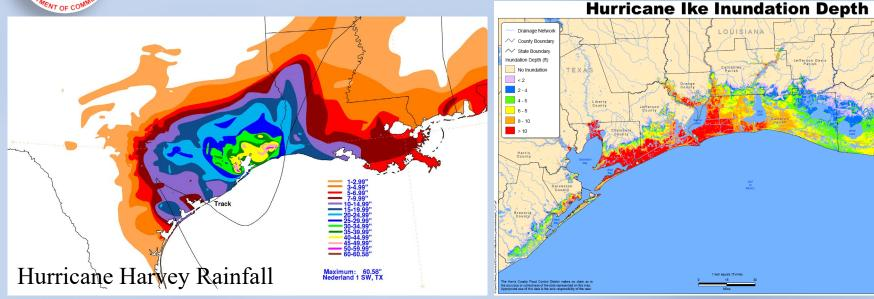


#### **Hurricane Camille 1969**

- Wasn't classified as a tropical storm until about 80 hrs before landfall as a category 5 hurricane
- Intensified from 75 mph
  winds (category 1) to 120
  mph winds (category 3) in
  24 hours

# OR PROPERTY OF THE PROPERTY OF

#### **Extreme Weather Impacts**



- Understand the Weather Hazards that impact your location.
- Have an All Hazard Approach
- Understand the weather forecast and warning information that can help you prepare (strengths and limitations)
- Have a realistic plan



#### National Weather Service Resources

- National Weather Service
  - Web site will show local NWS Office
  - www.weather.gov
- NWS Storm Prediction Center
  - Severe Thunderstorms/Tornadoes
  - www.spc.noaa.gov
- NWS National Hurricane Center
  - www.nhc.noaa.gov
- NWS Weather Prediction Center
  - Heavy Rainfall/Winter Weather
  - www.ncep.wpc.noaa.gov